

SHORT PLAT POR. OF GOV. LOT 2, SW 1/4, SW 1/4, SEC. 12, TWP. 24N, RGE 4E, W.M.

DECLARATION OF SHORT PLAT:

WE THE UNDERSIGNED OWNER(S) OF INTEREST IN THE LAND HEREIN DESCRIBED DO HEREBY MAKE A SHORT PLAT PURSUANT TO RCW 58.17.060 AND DECLARE THIS SHORT PLAT TO BE THE GRAPHIC REPRESENTATION OF THE SAME, AND THAT SAID SHORT PLAT IS MADE WITH THE FREE CONSENT AND IN ACCORDANCE WITH THE DESIRE OF THE OWNER(S).

IN WITNESS WHEREOF WE HAVE SET OUR HANDS AND SEALS

OWNER:

MICHAEL E. MORGAN, TRUSTEE OF THE LADYBUG TRUST

ACKNOWLEDGEMENT:

STATE OF WASHINGTON COUNTY OF KING

I CERTIFY THAT I KNOW OR HAVE SATISFACTORY EVIDENCE THAT MICHAEL E. MORGAN IS THE PERSON WHO APPEARED BEFORE ME, AND SAID PERSON ACKNOWLEDGED THAT HE SIGNED THIS INSTRUMENT, ON OATH STATED THAT HE WAS AUTHORIZED TO EXECUTE THE INSTRUMENT AND ACKNOWLEDGE IT AS THE TRUSTEE OF THE LADYBUG TRUST, AS TO LOTS A, B AND C, TO BE THE FREE AND VOLUNTARY ACT OF SUCH PARTY FOR THE USES AND PURPOSES MENTIONED IN THE INSTRUMENT.

SIGNATURE OF

NOTARY PUBLIC

TITLE: _____

DATED

MY APPOINTMENT EXPIRES _____

EASEMENT PROVISIONS:

THE 20 FOOT WIDE INGRESS/EGRESS AND UTILITIES EASEMENT CREATED HEREBY AND SHOWN ON SHEET 2 OF THIS SHORT PLAT MAP SHALL BE FOR THE BENEFIT OF LOTS 1 AND 2 OF THIS SHORT PLAT. BOTH PUBLIC AND PRIVATE UTILITIES WILL HAVE THE ALLOWANCE TO SERVE SAID LOTS AND ANY SAID UTILITIES BUILT SHALL BE SET BY UNDERGROUND CONSTRUCTION. MAINTENANCE OF SAID INGRESS/EGRESS AND UTILITIES EASEMENT SHALL BE THE RESPONSIBILITY OF THE LOTS BENEFITING FROM SAID EASEMENT

EXISTING LEGAL DESCRIPTION:

LOTS A, B AND C OF MERCER ISLAND SHORT PLAT NUMBER MI-76-8-027, RECORDED UNDER RECORDING NUMBER 7702170577, AND AS AMENDED BY BOUNDARY LINE REVISION PER CITY OF MERCER ISLAND FILE NO. MI-82-08-15 AS RECORDED UNDER RECORDING NUMBER 8211169001, SAID SHORT PLAT BEING A PORTION OF BLOCK A, REPLAT OF ISLAND PARK, ACCORDING TO THE PLAT THEREOF, RECORDED IN VOLUME 13 OF PLATS, PAGE 58, IN KING COUNTY, WASHINGTON;

TOGETHER WITH SECOND CLASS SHORELANDS ADJACENT THERETO; AND

TOGETHER WITH AN EASEMENT FOR INGRESS AND EGRESS OVER AN EXISTING PRIVATE ROADWAY LOCATED UPON PROPERTY ADJOINING AS CREATED BY EASEMENTS RECORDED UNDER RECORDING NUMBERS 3860939 AND 3927412, AND ALSO AS DELINEATED ON THE FACE OF SAID BOUNDARY LINE REVISION; AND

TOGETHER WITH PARKING INGRESS, EGRESS AND DRAINAGE EASEMENT AS ESTABLISHED BY PARKING AREA EASEMENT RECORDED UNDER RECORDING NUMBER 5094317 AND AS FURTHER DESCRIBED IN DEED RECORDED UNDER RECORDING NUMBER 8308170194; AND

TOGETHER WITH THAT CERTAIN EASEMENT FOR UNDERGROUND AND OVERHEAD UTILITIES AS ESTABLISHED BY UTILITY EASEMENT RECORDED UNDER RECORDING NUMBER 9304061280.

SITUATE IN THE COUNTY OF KING, STATE OF WASHINGTON.

NEW LOTS LEGAL DESCRIPTION:

LOTS 1 AND 2 OF MERCER ISLAND SHORT PLAT NUMBER

RECORDED_____ ___ UNDER RECORDING NUMBER ___

MERCER ISLAND FILE NO.

RECORDING CERTIFICATE

Filed for record this____day of_____ 2019_____dt_____M., in book______of SURVEYS at page_____at the request of DAVID EVANS AND ASSOCIATES

DIVISION OF RECORDS & ELECTIONS

Supt. of Records

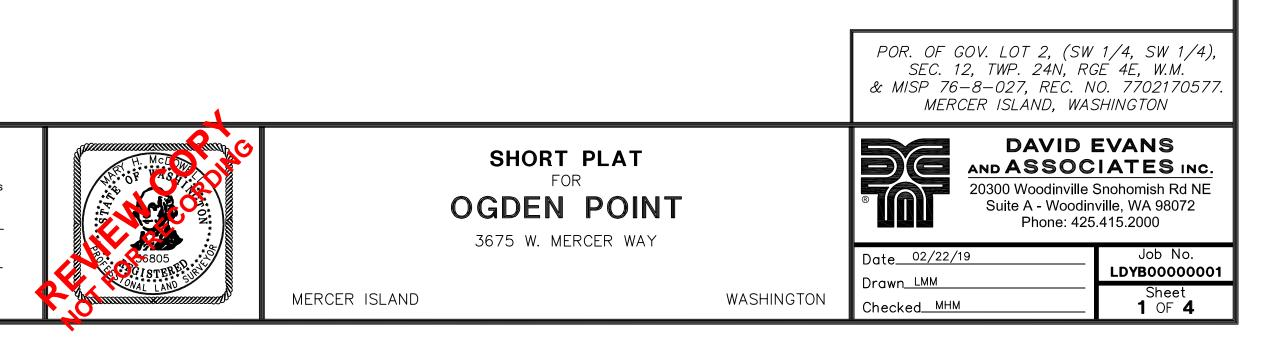
NO._

Manager REC.

SURVEYOR'S CERTIFICATE

This map correctly represents a survey made by me or under my direction in conformance with the requirements of the SURVEY RECORDING ACT at the request of

> in_______FEBRUARY______, 2019 _____CERT. NO._36805__



APPROVALS:

CITY OF MERCER ISLAND: ENGINEERING EXAMINED AND APPROVED THIS____ DAY OF _____, 2019

CITY ENGINEER

CITY COUNCIL: EXAMINED AND APPROVED THIS____ DAY OF _____, 2019

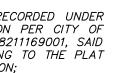
CODE OFFICIAL, CITY OF MERCER ISLAND

ATTEST____ CLERK

KING COUNTY DEPARTMENT OF ASSESSMENTS:

EXAMINED AND APPROVED THIS ____ DAY OF _____, 2019

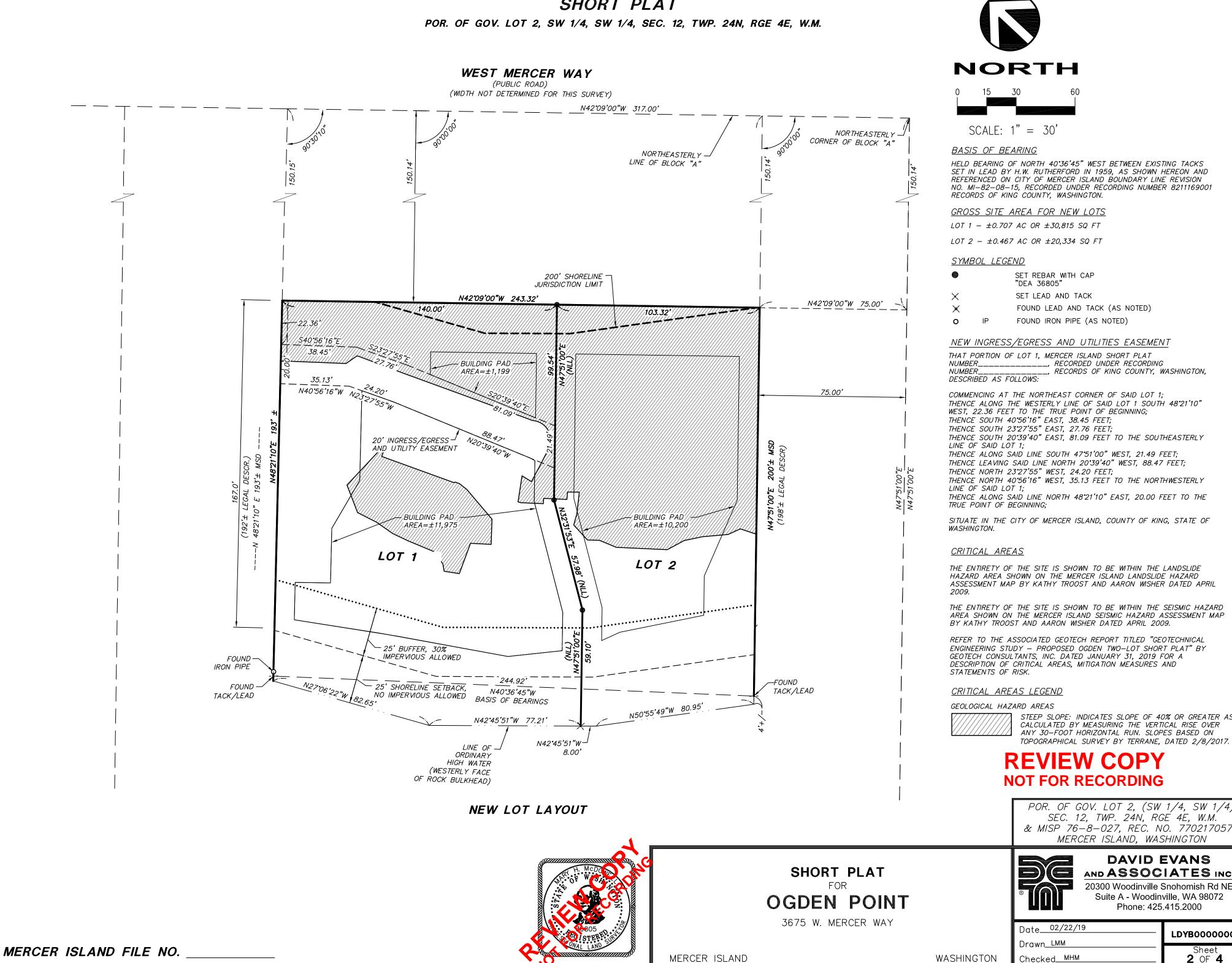
DEPUTY KING COUNTY ASSESSOR KING COUNTY ASSESSOR ACCOUNT NUMBERS 362350-0273, 362350-0274 AND 362350-0275



REVIEW COPY NOT FOR RECORDING

RECORDS OF KING COUNTY, WASHINGTON.

SHORT PLAT



HELD BEARING OF NORTH 40'36'45" WEST BETWEEN EXISTING TACKS SET IN LEAD BY H.W. RUTHERFORD IN 1959, AS SHOWN HEREON AND REFERENCED ON CITY OF MERCER ISLAND BOUNDARY LINE REVISION NO. MI-82-08-15, RECORDED UNDER RECORDING NUMBER 8211169001

STMDOL LLOLIND		
		SET REBAR WITH CAP "DEA 36805"
X		SET LEAD AND TACK
×		FOUND LEAD AND TACK (AS NOTED)
0	IP	FOUND IRON PIPE (AS NOTED)

NEW INGRESS/EGRESS AND UTILITIES EASEMENT

____, RECORDED UNDER RECORDING _, RECORDS OF KING COUNTY, WASHINGTON,

COMMENCING AT THE NORTHEAST CORNER OF SAID LOT 1; THENCE ALONG THE WESTERLY LINE OF SAID LOT 1 SOUTH 48'21'10" WEST, 22.36 FEET TO THE TRUE POINT OF BEGINNING; THENCE SOUTH 20'39'40" EAST, 81.09 FEET TO THE SOUTHEASTERLY THENCE ALONG SAID LINE SOUTH 47'51'00" WEST, 21.49 FEET; THENCE LEAVING SAID LINE NORTH 20'39'40" WEST, 88.47 FEET; THENCE NORTH 40'56'16" WEST, 35.13 FEET TO THE NORTHWESTERLY THENCE ALONG SAID LINE NORTH 48°21'10" EAST, 20.00 FEET TO THE

SITUATE IN THE CITY OF MERCER ISLAND, COUNTY OF KING, STATE OF

THE ENTIRETY OF THE SITE IS SHOWN TO BE WITHIN THE LANDSLIDE HAZARD AREA SHOWN ON THE MERCER ISLAND LANDSLIDE HAZARD ASSESSMENT MAP BY KATHY TROOST AND AARON WISHER DATED APRIL

THE ENTIRETY OF THE SITE IS SHOWN TO BE WITHIN THE SEISMIC HAZARD AREA SHOWN ON THE MERCER ISLAND SEISMIC HAZARD ASSESSMENT MAP BY KATHY TROOST AND AARON WISHER DATED APRIL 2009.

REFER TO THE ASSOCIATED GEOTECH REPORT TITLED "GEOTECHNICAL ENGINEERING STUDY - PROPOSED OGDEN TWO-LOT SHORT PLAT" BY GEOTECH CONSULTANTS, INC. DATED JANUARY 31, 2019 FOR A DESCRIPTION OF CRITICAL AREAS, MITIGATION MEASURES AND

> STEEP SLOPE: INDICATES SLOPE OF 40% OR GREATER AS CALCULATED BY MEASURING THE VERTICAL RISE OVER ANY 30-FOOT HORIZONTAL RUN. SLOPES BASED ON

REVIEW COPY

POR. OF GOV. LOT 2, (SW 1/4, SW 1/4), SEC. 12, TWP. 24N, RGE 4E, W.M. & MISP 76-8-027, REC. NO. 7702170577. MERCER ISLAND, WASHINGTON

	DAVID EVANS
))(AND ASSOCIATES INC
M	20300 Woodinville Snohomish Rd NE Suite A - Woodinville, WA 98072 Phone: 425.415.2000

Sheet 2 OF 4

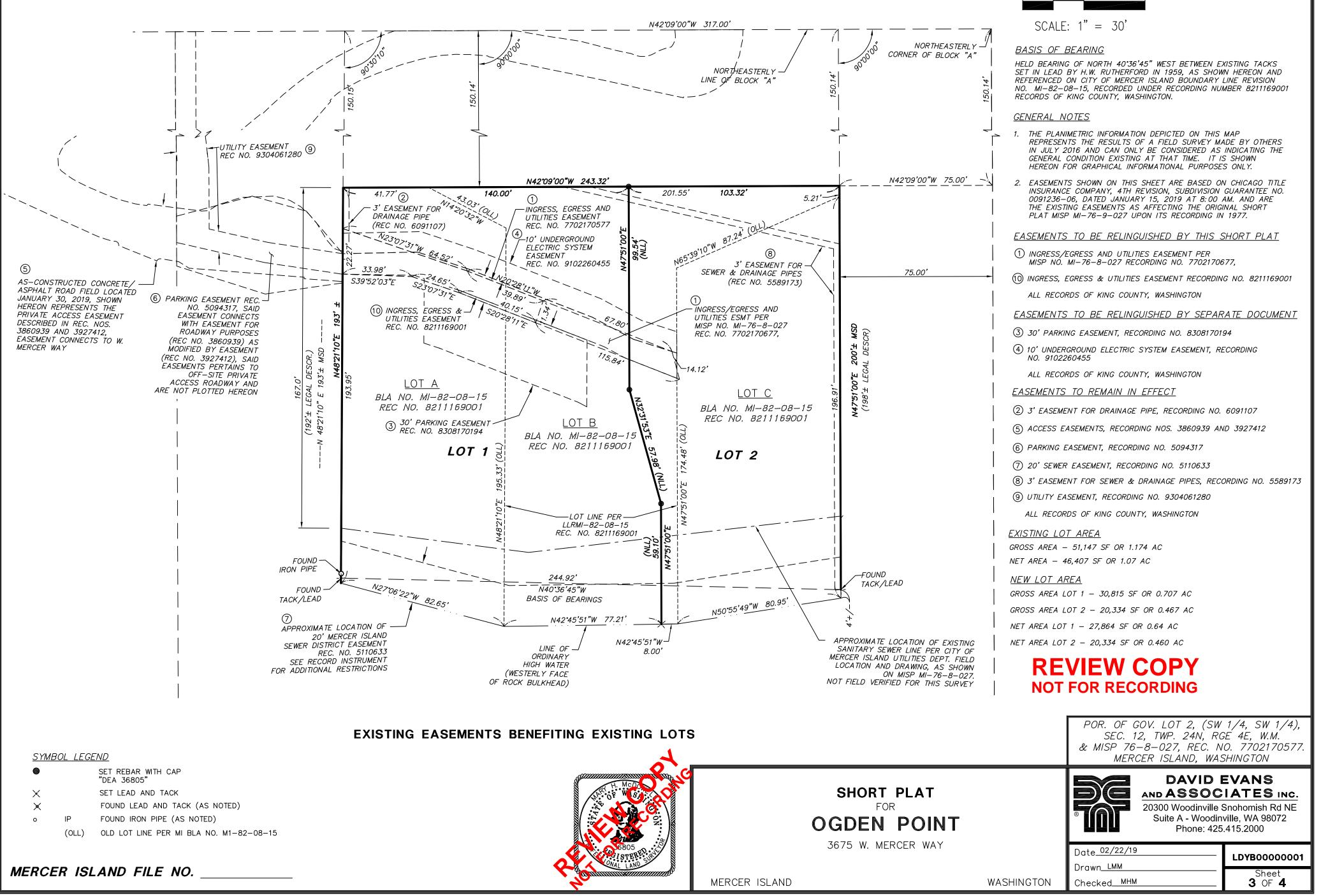
LDYB00000001

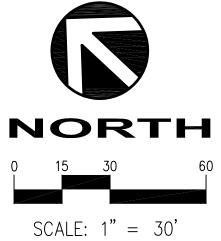
SHORT PLAT

POR. OF GOV. LOT 2, SW 1/4, SW 1/4, SEC. 12, TWP. 24N, RGE 4E, W.M.

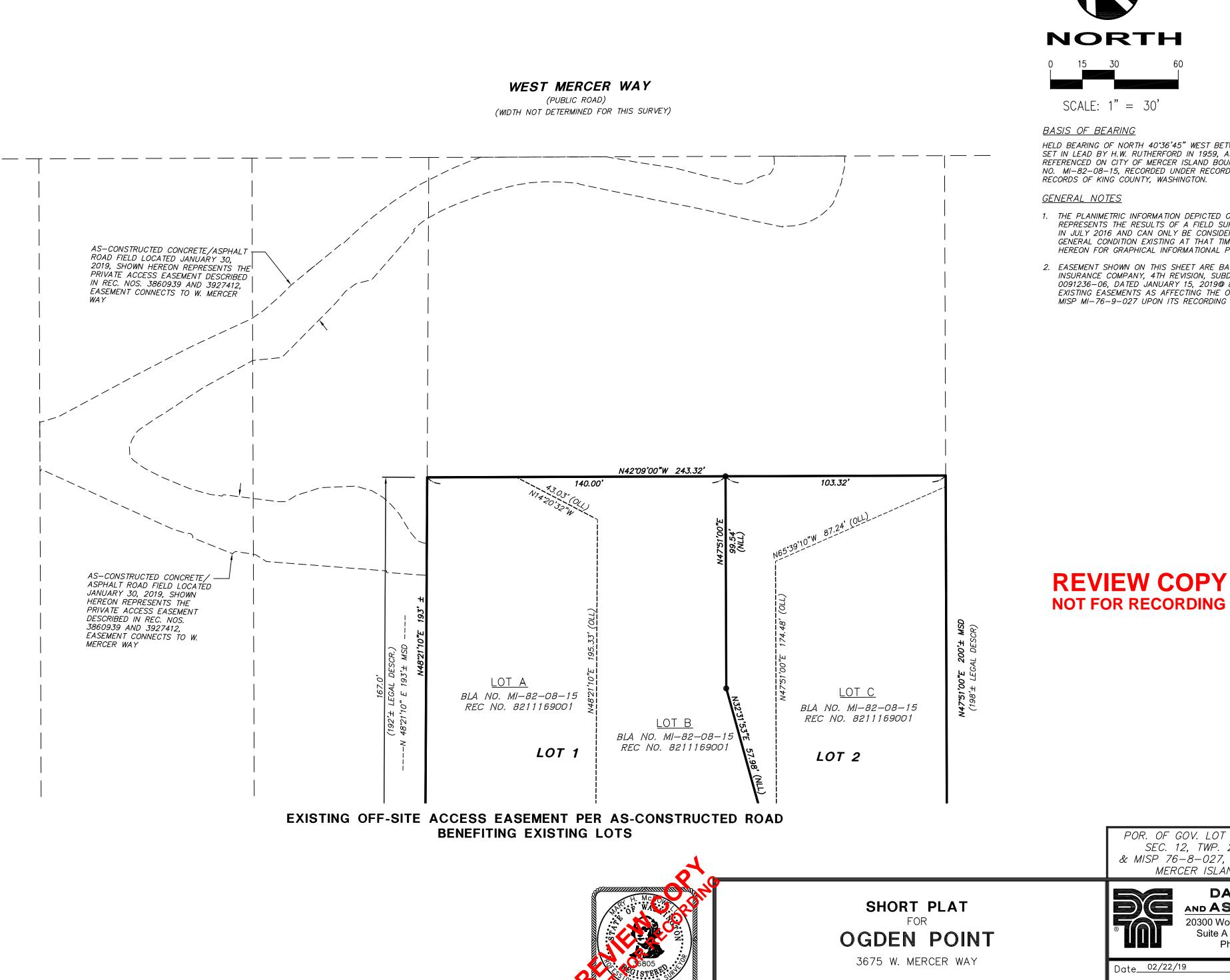
WEST MERCER WAY

(PUBLIC ROAD) (WIDTH NOT DETERMINED FOR THIS SURVEY)






SHORT PLAT POR. OF GOV. LOT 2, SW 1/4, SW 1/4, SEC. 12, TWP. 24N, RGE 4E, W.M.



MERCER ISLAND FILE NO.



BASIS OF BEARING

HELD BEARING OF NORTH 40°36'45" WEST BETWEEN EXISTING TACKS SET IN LEAD BY H.W. RUTHERFORD IN 1959, AS SHOWN HEREON AND REFERENCED ON CITY OF MERCER ISLAND BOUNDARY LINE REVISION NO. MI-82-08-15, RECORDED UNDER RECORDING NUMBER 8211169001 RECORDS OF KING COUNTY, WASHINGTON.

<u>GENERAL NOTES</u>

- 1. THE PLANIMETRIC INFORMATION DEPICTED ON THIS MAP REPRESENTS THE RESULTS OF A FIELD SURVEY MADE BY OTHERS IN JULY 2016 AND CAN ONLY BE CONSIDERED AS INDICATING THE GENERAL CONDITION EXISTING AT THAT TIME. IT IS SHOWN HEREON FOR GRAPHICAL INFORMATIONAL PURPOSES ONLY.
- 2. EASEMENT SHOWN ON THIS SHEET ARE BASED ON CHICAGO TITLE INSURANCE COMPANY, 4TH REVISION, SUBDIVISION GUARANTEE NO. 0091236–06, DATED JANUARY 15, 2019@ 8:00 AM. AND ARE THE EXISTING EASEMENTS AS AFFECTING THE ORIGINAL SHORT PLAT MISP MI-76-9-027 UPON ITS RECORDING IN 1977.

POR. OF GOV. LOT 2, (SW 1/4, SW 1/4), SEC. 12, TWP. 24N, RGE 4E, W.M. & MISP 76-8-027, REC. NO. 7702170577. MERCER ISLAND, WASHINGTON DAVID EVANS AND ASSOCIATES INC. 20300 Woodinville Snohomish Rd NE Suite A - Woodinville, WA 98072 Phone: 425.415.2000 Date___02/22/19 LDYB00000001 Drawn<u>LMM</u> Sheet **4** OF **4** WASHINGTON MERCER ISLAND Checked_________